

PARTNERS FOR CLEAN STREAMS

2012 PCS BOARD OF DIRECTORS & EXECUTIVE DIRECTOR





Patrick Lawrence, Ph.D.: President

Tim Schetter: VP & Secretary

Colleen Dooley: Treasurer

Andrew Curran: Board member

Shawn Reinhart: Board member

Phil Blosser: Board member

Terry Shankland: Board member

Elliot Tramer: Board member

Kristina Patterson: Executive Director







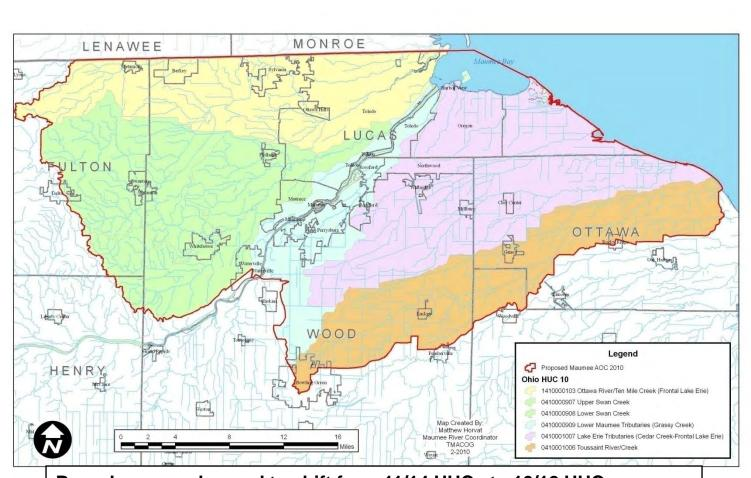
ABOUT THE ORGANIZATION By Kris Patterson, Executive Director

PCS AND MAUMEE RAP COMMITTEE

- Formed in 2007 grew out of the Maumee RAP Program
- A 501(c)3 non-profit community organization
- Supports local and regional water quality improvements
- Maumee RAP Committee is nestled in PCS organization and works side-by-side with State and Federal RAP program

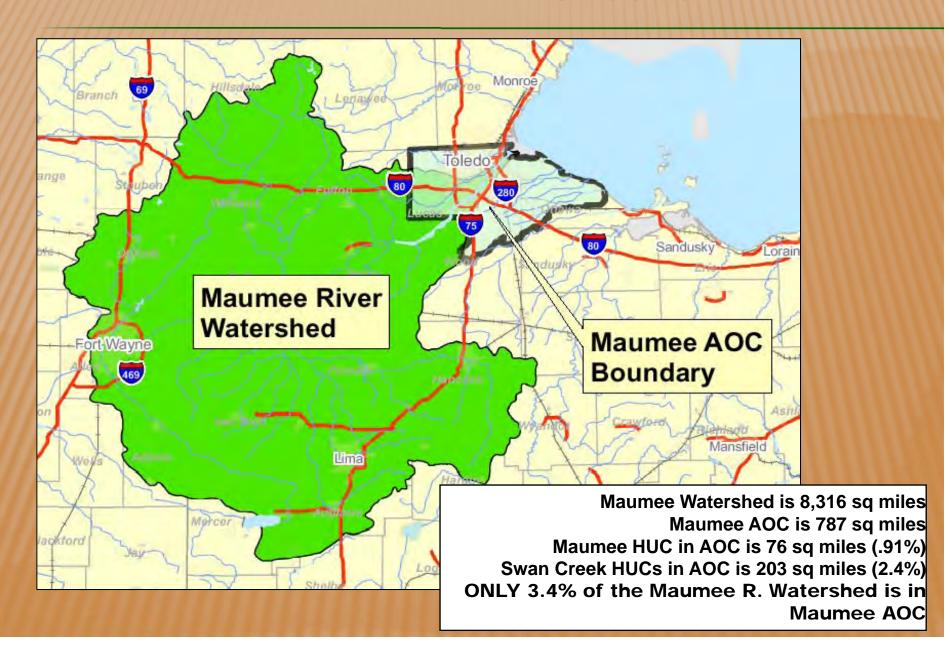


MAUMEE AREA OF CONCERN VS WATERSHEDS



Boundary was changed to shift from 11/14 HUCs to 10/12 HUCs. Maumee AOC is six 10-digit HUCs totaling 11 independent watersheds. Maumee AOC is 787 sq miles.

MAUMEE WATERSHED VS AREA OF CONCERN



LOCAL INVOLVEMENT - LOTS OF PARTNERS

- Project Planning, development and implementation
- Diversified funding sources (grants, foundations, private donations)
- Legislative updates/support
- Lead for partnership building, planning, and implementation
- Local umbrella for all to collaborate under
- Here's a sample of our partners (list not all inclusive)...









Perstorp





























WHAT DO WE DO? By Kris Patterson, Executive Director

10TH ANNUAL PARTNERING FOR CLEAN STREAMS YOUTH/SCOUT PATCH PROGRAM

Sunday, March 4, 2012

- PCS Workshop
- 81 total participants
- Attendants earned Maumee RAP Patch
- Activities based on land management, conservation, and environmental restoration

Saturday, April 21, 2012

- Global Youth Service Day
 - Over 100 volunteers
 - Over 200 drains stenciled
 - Over 500 educational flyers throughout neighborhoods
- 10 Jurisdictions & Municipalities



8TH ANNUAL GET THE LEAD OUT! CLEAN UP

Mid May to Mid August 2012

- June, July, and August when the water levels are lower
- Multiple Maumee River sites after the fishing runs
- Do-it-yourself kits provided, giving groups flexibility

 Great for adult and youth service organizations





15TH ANNUAL CLEAN YOUR STREAMS DAY

September 17, 2011

- 726 Total Participants
- 50 land sites and 1 boat site cleaned
- 22,840 lbs (18,700 lbs garbage + 276 tires)

Peculiar Items Found: gun safe, prom dress, koala statue, 18' boat w/motor, pipe organ, 1988 hunting license, antique ringer washing machine, parking tickets (5), Employee of the Month award, 1973 Pepsi can, book bag w/anatomy &





WHAT ELSE?

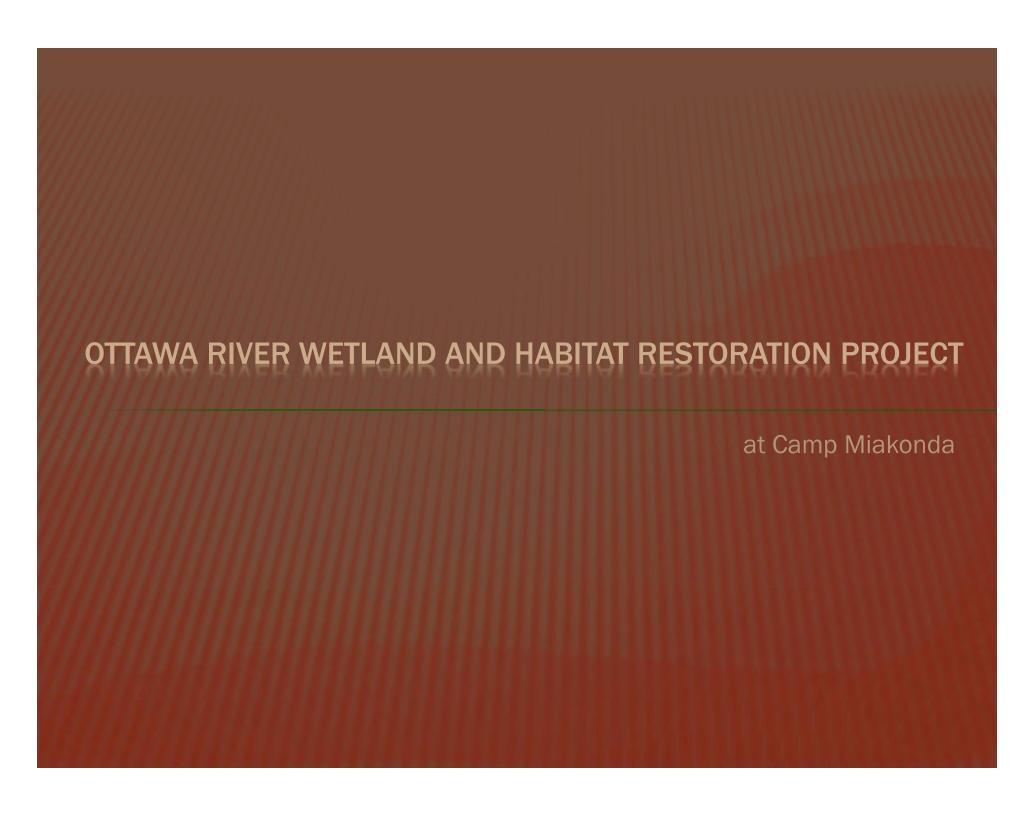
- Watershed-planning (Stage 2 Watershed Plan)
- Research (like the Wetland Inventory)
- Secure grants (like the Miakonda grant)
- Collaborate with other environmental partners
- Host workshops and field days
- Fundraising











CAMP MIAKONDA AND OTTAWA RIVER RESTORATION

- \$1.36 Million GLRI grant from US EPA
 - 3 year duration Sept 2010-Dec 2013
- Goals of restoration project
 - Restore/enhance approx. 10 acres
 & approx 30 acres associated
 - Reduce erosion & stream bank restoration from 1200' of adjacent Ottawa River
 - Increase in-stream habitat for fish and macro invertebrates
 - Increase diversity of in-water habitat for Lake Sawyer, allowing fish to winter over and allowing more active use of Lake Sawyer by Scouts
 - Encourage educational use of wetland, lake, river, and upland habitat
 - Project contributes to BUI (Beneficial Use Impairment) goals and improvements for BUI 14 - Loss of Fish and Wildlife Habitat & BUI 3 - Degradation of Fish and Wildlife Habitat



OUTCOMES

Ecologically

- Stable stream bank, less sediment in river
- In stream fish habitat
- Maintain connected floodplain
- Diversify habitat
- Increased wildlife use

Camp

- Multi-uses, return active use of Lake, wetland
- Renewed programming
- Signage/Education
- Paths, trails, and access points
- Broaden use/partnership opportunities



MIAKONDA UPDATE

- Received 401/404 permit
- Received updated/corrected plans and specs
- Performed selective tree removal to be sensitive
 Indiana bat exclusion areas and times
- Updated website with info on Miakonda
- Many presentations to area groups
- Putting consolidated bid request out for stream restoration, lake restoration, habitat management, plantings, and wetland creation
- Construction to occur in Sept/Oct 2012



ANTICIPATED TIMELINE

- Now Sept: Final plan set, permits secured, bid process and award contracts
- August Sept: harvest and re-locate plants
- Early Sept Mid Oct: overall construction period
 - Early Sept: prep site (grub, maybe drain Lake)
 - After Sept. 7: work begins in earnest
 - Mid/Late Sept: stream restoration
 - Sept-Oct: Lake work in phases, overlap with stream
- 2013: Remaining work is follow up for planting, repairing site conditions, monitoring and adaption
- 2016 and beyond- Educational and hands on interaction with the restored areas (Lake, wetlands, trails, signs, etc)

JOB'S CHALLENGE PROGRAM

- NOAA cooperative agreement to implement and oversee "Maumee Corps" in the AOC
- Habitat restoration while putting people to work
- Outcomes: >1000 acres of habitat improved, >15,840
 linear feet of streambank improved, and more
- Outcomes: 26 seasonal, part-time, temporary and/or full time positions over the next 18+ months
- PCS will have small team floating from project to project
- Metroparks will have a large dedicated team for their management areas
- Partners: Metroparks, The Nature Conservancy, City of Toledo, UT, and Boy Scouts

CAMP MIAKONDA AND OTTAWA RIVER RESTORATION



Enhance wetlands



Rubble piles between River & Lake Sawyer





Address severe stream bank erosion

CONTACT US

- PCS Staff
- 419.874.0727 office
- Executive.Director@PartnersForCleanStreams.org
- www.PartnersForCleanStreams.org
- Like us on Facebook to stay up-to-date
- Check out our new 2011 Annual Report
- Donate online to support our activities

Working towards fishable, swimmable, and drinkable waters for all the people (and wildlife) that live, work, and play in Northwest Ohio.